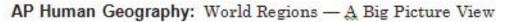
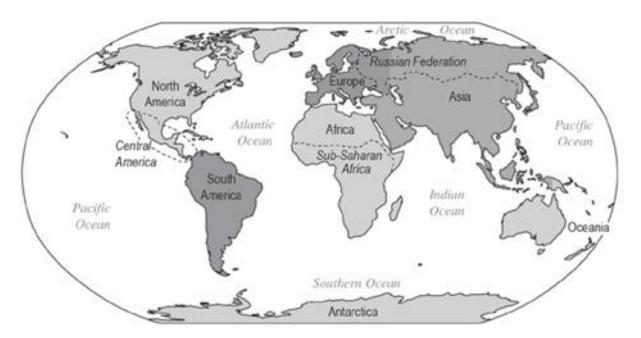
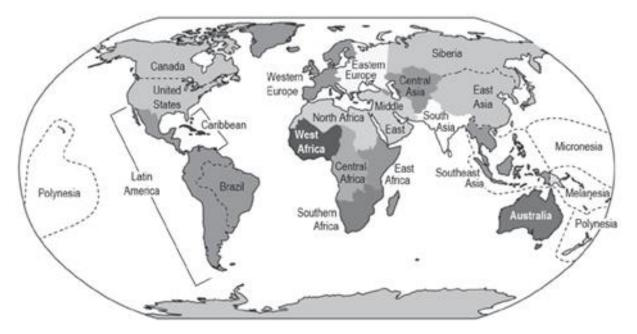
## **World Regions Maps**

There are many different ways to divide the world into formal regions. Some regions can be defined based on cultural characteristics (language, religion, economic development, etc.) and some on physical characteristics (climate, landforms, resources, etc.) of places. Sometimes regions overlap or have transitional zones between them. Not all geographers agree on how each region is defined, so the following regions have been identified as the regions that the College Board will use. We will discuss the regions throughout the year and look at what characteristics identified them. We will also look at other examples beyond these two maps.





AP Human Geography: World Regions - A Closer Look



From the Course Description Book for AP Human Geography, 2015